Learning Effectivess of Virtual Land Surveying Simulator for Blended Open Distance Learning Amid Covid-19 Pandemic

Yeap Chu Im¹, Muhammad Norhadri Bin Mohd Hilmi², Tan Cheng Peng³ Azrina Jamal⁴, Noor Halizah binti Abdullah⁵, Suzi Iryanti Fadilah⁶ School of Science and Technology, Wawasan Open University, Penang, Malaysia^{1,2, 3, 4} School of Housing, Building and Planning, Universiti Sains Malaysia, Penang, Malaysia⁵ School of Computer Sciences, Universiti Sains Malaysia, Penang, Malaysia⁶

Abstract-Many universities worldwide were forced to physically close campuses due to lockdown and resumed the inperson classes compliant with a stringent set of standards of procedures (SOPs) as Covid cases drop. This has profoundly disrupted the hands-on lab face-to-face learning process that is harder to be moved online. Virtual simulation lab could be the answer and its use in many courses has been extensively studied. However, it is relatively little studied when it comes to land surveying courses. The purpose of the study is to explore the learning effectiveness of virtual surveying field lab for blended open distance learning (ODL) students at Wawasan Open University (WOU) in the time of Covid-19. This study used a mixed-method that combines qualitative and quantitative approaches to get a fuller picture and deeper meaning of learning behavior while using descriptive and inferential statistical methods in SPSS platform. Respondents were selected using the purposive sampling method. Survey questionnaires were designed and distributed to students before and after lab simulation class. Instructors were interviewed after the lab simulation class. Students' learning results for the surveying course were compared with the past-year examination results at pre-Covid-19 times before the virtual simulator was introduced. Both qualitative and quantitative data set were collected and analyzed. The findings revealed that the virtual simulator has enhanced students' learning interest and efficiency for surveying course in a ODL setting. Both students and instructors have responded positively towards the virtual simulator learning experiences. Students' achievement in the final examination amid Covid-19 was better than pre-Covid-19 performance. It is recommended that the virtual simulator shouldn't be a replacement to physical instrument but as a complement.

Keywords—Covid-19; 3D simulator; virtual laboratory; land surveying; blended open distance learning

I. INTRODUCTION

The abrupt outbreak of Covid-19 pandemic has forced many universities worldwide to temporarily close physical campuses due to lockdown and shifted the in-person classes to online mode. However, the practical lab class that requires hands-on and is more difficult to be moved online has to be halted and to be adjourned to a much later time. Even if the hands-on lab is forcibly moved online, the hands-on lab most likely has to go hands-off, leaving out the hands-on experience whereby students passively watching the demonstration videos

from the instructors, that either live or pre-recorded. Like the other countries, Malaysia resorted to the extreme measures to curb the spread of the Covid-19, began to implement the unprecedented lockdown starting in March 2020 until May 2020 with the gradually eased lockdown restrictions. Universities in Malaysia, public and private, have not been spared from the impacts of the Covid-19, were ordered by the Higher Education Ministry to stay shut physically and to go fully online until end of 2020, with a few exceptions that let students who need to carry out practical laboratory work using specialized equipment to enter the campus, subjected to the stringent set of standard operating procedures (SOPs) [1]. In January 2021, following a second wave of Covid-19, much of the country again was into its second major lockdown. The whole nation was plunged back into a full lockdown in June 2021 as third wave hit. In virtue of the national vaccine rollout success, universities finally opened their campus doors to fully vaccinated students to return starting Oct 2021, but still with strict SOPs in place [2]. Admittedly, with many un-certainties and the ups and downs of repetitive lockdowns, the Covid-19 pandemic has indeed profoundly disrupted the whole educational system and in particular, the hands-on lab face-toface learning process.

Nonetheless, the land surveying hands-on outdoor lab has faced its own unique challenges even before the Covid-19 pandemic [3-10]. The physical surveying instruments that are generally sensitive and delicate have to be handled with great care, but wear out despite years of good maintenance, and get expensive when replacing with more up-to-date or higher quality one. Insufficient quantity of the physical surveying instruments leads to the unequal access to the instruments when students are asked to practice in bigger groups. The practical session is further bounded by the location within the vicinity of the campus with the same terrain characteristics due to accessibility and safety issues; the unpleasant external environmental conditions like haze or rainy weather especially in this tropical climate zone; and the allotted time for the hands-on lab to cover fairly each surveying topics in the course syllabus. The demonstration on the operation of the surveying instruments from the instructors may not be seen clearly by the students in the field, particularly some detailed operation steps with tiny finger motion like setting up the instruments. After the demonstration, students are usually dispatched in groups to

carry out the fieldwork, often with little supervision, in the end, are asked to report their fieldwork results to the instructors and have no way to trace back their multi-steps process. All these factors have thrown wrenches to the learning process in getting students to familiarize with the use of modern surveying instruments and preparing them adequately for surveying work in the real world.

With these challenges in mind, virtual land surveying simulator seems like the perfect solution. But then in-depth study on the learning effectiveness of virtual surveying simulator should be conducted before incorporating it into the land surveying course curriculum. Although the use of virtual simulator has been extensively studied in many fields, but there have been relatively much lesser studies of its development and implementation when it comes to architecture-engineeringconstruction education, especially for land surveying courses, in an open distance education setting, to say the least [11-14]. Recognizing the value that comes after it, this study kicked off way before Covid-19. While working on the solution, this study proved to be very timely during the nationwide shutdown of on-campus teaching due to the Covid-19 surge. Therefore, the main objective of the study is to explore the learning effectiveness of virtual surveying field lab simulation for blended open distance learning (ODL) students at Wawasan Open University (WOU) in the time of Covid-19.

II. LITERATURE REVIEW

Ever since the emerging of this new virtual reality technology, computer generated simulation has been exponentially increased its use in many education and training courses involving hands-on laboratories in wide spectrum of fields, in particular, dominating mainly in science, engineering and medical, leading the trend by renowned universities and institutions like Massachusetts Institute of Technology (MIT), Carnegie Mellon University, to name a few; and its application has been extensively studied in the literature review over the past decade, showing great deal of interest in this topic worldwide [15-19]. In architecture-engineering-construction (AEC) education, the underpinning VR technology has been adopted to support design, visualization, structural analysis, hazards recognition, safety training, decision-making, operational training of heavy equipment such as cranes; without facing the dire do-or-die consequences as in real construction project.

Several successful attempts to explore in-depth the virtual laboratory for construction surveying are deemed valuable and commendable. Using QuickTime VR technology, Ellis et al. (2006) implemented an interactive multi-media learning resources for leveling survey only and evaluated its application among undergraduate students in the School of the Built Environment at Leeds Metropolitan University [20]. Mills and Barber (2008) employed virtual interactive learning tool running on AJAX for traversing survey only at Newcastle University's School of Civil Engineering and Geosciences [4]. In addition to levelling and traversing, a virtual simulator for survey training, SimuSurvey and an improved version using XNA gaming platform, SimuSurvey X, were developed at the Department of Civil Engineering in National Taiwan University that cover other surveying topics as well [3, 6, 21]. In the College of Technology at Purdue University, a virtual learning environment was created and a pilot study with undergraduate students was conducted for one chaining module only in surveying fundamental course before extending to differential level surveying module. [7, 22] Gao and Wu (2017) designed an experimental virtual surveying system using VR modeling language for students in Henan University of Urban Construction. [8] León and Morales (2018) created interactive survey instructor (ISI) that was being used by the surveying engineering school from University of Costa Rica for teaching two modules only, differential leveling and traversing [23]. In response to the Covid-19 pan-demic, Tingerthal and Kaoni (2021) prepared a virtual laboratory centered on a series of interactive videos for students at Northern Arizona University, without the gamifying survey experience that allows students to operate virtual instruments [10]. Whereas Bolkas et al. (2021) presented surveying reality (SurReal) software solution that simulated the virtual reality environment and surveying level instrument in an immersive and interactive virtual laboratory based on levelling task only at Pennsylvania State University Wilkes-Barre campus [9].

Triumphantly, all the findings of these studies related to the virtual laboratory for construction surveying in recent decade bring forth positive results and reach a conclusion on the betterment of teaching and learning process with the use of virtual simulation laboratory for surveying when querying about participants' perception [3, 4, 7, 9, 10, 20, 22, 23]. The findings are equally exciting when measuring the performances of the students. Kuo et al. (2007) found that approximately two-third of the students were able to answer correctly the follow-up guizzes after simulator lab class [3]. Hazar and Nicoletta (2011) presented the students' average e-grade using with the simulator was 65% [7]. Hazar et al. (2014) saw an increase of declarative knowledge by 28% in a given written test and procedural knowledge by 30% in a field surveying exercise among students who used the simulator [22]. Gao and Wu (2017) acclaimed the success of the university in winning a total of 60 person-time awards of undergraduate surveying skill competitions at national and provincial level, owing to the great teaching effect of the simulator [8]. Tingerthal and Kaoni (2021) reported students who completed 19 or more out of the 23 practice quizzes that interleave in the virtual lab has achieved higher scores (average=93.3%) on the summative quiz at the end of the module than students who completed less (average=63.7%) [10].

However, it is relatively little studied on the development and implementation of the virtual simulator in the field of architecture-engineering-construction, particularly, the land surveying course, in comparison to the vast study of simulator in other fields. Most of the universities involved in the studies are conventional brick-and-mortar universities with surveying courses primarily taught in-person, while developing the virtual surveying simulator as a webpage that is hosted on the internet server [20, 4, 8, 10, 20] or downloadable on personal computers with low-end graphic cards [3, 7] or as a lightweight web application [23] or as a software installed on a stationary workstations in the campus that work faster than a personal computer [9]. It is therefore fewer studies when it comes to pedagogical implementation in an open distance education setting in the pre Covid-19 era and also during the outbreak of Covid-19. This study is to answer the research question at the onset of the study whether the virtual surveying simulator has any effect on the learning interest and efficiency for open distance learning students amid Covid-19, that will help to fill the research gaps.

III. RESEARCH METHODOLOGY

A. Research Setting

Basic surveying course is the basic major course within the undergraduate construction management program at Wawasan Open University (WOU). It is an introductory course to the fundamentals of construction surveying that comprises the basic principles and branches of surveying, the use of survey instruments such as auto level, theodolite, EDM, total station, etc. the various common methods of surveying procedures such as levelling, traversing, bearing etc.; and the applications of surveying in building construction. Students from main campus in Penang and four geographically apart study centers at different locations in Perak, Johor, Kuala Lumpur and Sarawak, are required to take this basic surveying course in the first year of their studies and to complete it in one semester. In year 2020, there were 208 active current undergraduate construction management program students and about 30 of them taking basic surveying course in each year cohort. These students were invited to participate in the virtual surveying field lab simulation class, along with 21 graduating students and 53 graduated students as well, so to compare between those with and without prior knowledge of surveying background.

B. Ecosystem Approach

Being an ODL university, WOU robust virtual learning spaces are naturally flexible and accessible to cater to students' online and remote learning experience as shown in Fig. 1, even despite the interruption brought about by Covid-19. Learning management system (LMS) at WOU uses MOODLE that delivers one stop service for students [24]. Through the LMS gateway, the surveying course page provides for students all the surveying materials at one place including surveying course materials, lab manual, lab procedures, demo videos and animations, quizzes, course assignments, past year exam papers, online forum, announcements, additional web resources, library learning resources etc. On the other hand, for instructors, it provides LMS analytic reports of users' access and views, customization, instructor supports, helpdesk etc. The online submission system (OAS) is where the students can submit, resubmit, apply submission extension, and view the grades and feedback of their written assignments whilst the instructors can assess the assignments, give comments, moderate and export the marks, approve students' request, set deadlines and mark allocation etc. However, there have been physical surveying field labs with practical training initially conducted on-campus that had to go online due to the nationwide shutdown of on-campus teaching. As such, the virtual surveying lab simulators that are available to students and instructors to install onto personal computers / laptops or to access it through local network remotely made it possible for online surveying lab classes to continue effectively.

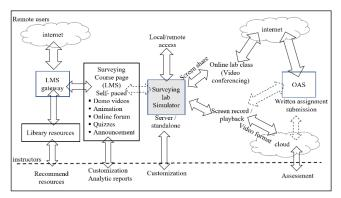


Fig. 1. Ecosystem of Virtual Learning Platforms for Surveying Courses.

C. Virtual Land Surveying Simulator

Amid the Covid-19 pandemic, virtual land surveying simulator was introduced for the first time to students before the physical surveying field lab class was conducted on WOU main campus and four regional learning centers, with the stringent SOPs in place such as masking, temperature screening, social distancing, MySejahtera scanning etc. After the first introduction, students would then access it remotely by downloading and installing the virtual simulator onto their own personal devices or to access it through local network, for their own practices. The virtual surveying simulator used in this study is SimuSurveyX, an improved version of a computerbased survey surveying simulator, SimuSurvey that was first developed by researchers from Department of Civil Engineering in National Taiwan University using OpenGL graphic library and the C# object-oriented programming (OOP) language [21]. A feasibility study on the original version of the virtual surveying simulator was conducted [3]. Following that the user interface of SimuSurvey was then redesigned by using user-centered design (UCD) approach [5]. The original version was further improvised by using XNA gaming platform. SimuSurveyX provides a virtual environment and simulates various surveying instrument and accessories for users' manipulation controlling like auto level, theodolite, total station, tripod, reflector prism, level staff and ranging rod. It covers five basic surveying training activities namely leveling, horizontal angle & vertical angle surveying, traversing and free mode surveying [6].

D. Sampling Method and Instrument

Prior to the virtual surveying field lab simulation classes with students, instructors attended the training workshop on the operation of the virtual surveying instrument through the scheduled meeting online. Pre and post survey questionnaires were de-signed and distributed to the students before and after the virtual surveying field lab classes. There were three sections in the pre-survey whereas there were two sections in the post-survey. The instructors who are also the subject experts were interviewed after the virtual lab classes as well. The total respondents who have responded voluntarily to participate in this study are 28 students and 7 instructors of WOU. Both students and instructors were identified and selected as the respondents using the purposive sampling method. During the virtual lab classes, instructors gave demonstration and guided the students for five virtual surveying activities namely distance measurement, angle & direction measurement, levelling, traversing and calculation related to surveying, in order to achieve the learning objectives whereby students should be able to set up the virtual surveying instruments, to perform measurements using different virtual surveying instruments and to carry out calculation related to surveying.

E. Data Collection and Analysis Procedures

At the end of the virtual lab classes, students were asked to answer the quizzes related to the surveying activities and their answers were graded. As the basic surveying course is offered at WOU every academic year, students' learning results for basic surveying course are tested again in the final examination at the end of the semester and these results were compared with the past year examination results at pre-Covid-19 times before the virtual surveying simulator was introduced. Mixed method combining qualitative and quantitative approaches is used in this study whereby the quantitative data set was collected and analyzed using descriptive and inferential statistical methods in Statistical Package for Social Sciences (SPSS v. 28) software platform while the qualitative data set was examined further to get a fuller picture and to perceive deeper meaning of students' learning behavior, with the primary objective to explore the learning effectiveness of virtual land surveying field lab simulation for blended open distance learning (ODL) students at WOU in the time of COVID-19 pandemic.

IV. RESULTS

A. Demographic Characteristics

The virtual surveying field lab simulation class was planned for construction management program students in year 2020, there were 208 active current undergraduate, 21 graduating students and 53 graduated students invited to participate the study. A total of 28 students responded. Two anonymous pre and post survey questionnaires were designed in the form of binary yes or no questions, multiple choices, a 4point Likert-type scale, as follows, 1=strongly disagree to 4=strongly agree, and open-ended questions whereby their other comments were also welcome. In the pre-survey questionnaires, there were three sections. The first section was to attain the background of students that include age, year of studies, prior knowledge in surveying courses, work and surveying experiences etc. Overall, we had a good balanced distribution among participants with diversified demographic and background characteristics (Table I).

B. Pre-Survey

The second section of the pre-survey questionnaires was to gauge students' attitude towards conventional surveying course without virtual surveying simulator that comprises of three parts: students' degree of interest in surveying course itself, their degree of interest in operation of physical surveying instrument and their challenges in handling the physical instrument. Students were asked to indicate their level of agreement with statements in this section. Using boxplot, Fig. 2 to 5 illustrates the students' responses to the statements. Fig. 2 shows that students generally were keen in surveying course itself, for example, statement 1: I am very interested in the surveying course (median=3); statement 9: the surveying course prepares me for the sub-sequent higher-level courses in my overall study (median=3); and statement 13: I think the surveying course is useful for my profession (median=3).

Fig. 3 shows that students mostly were keen in learning how to operate physical surveying instrument, for example, statement 1: I am very interested in the operation of physical surveying instrument (median=3); however, majority of the students disagree statement 14: operating physical surveying instrument is easy (median=2); and they are willing to spend more time to practice on how to operate physical surveying instrument after leaving lab class in statement 18 (median=3).

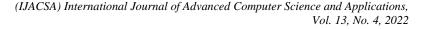
Fig. 4 shows that students faced many challenges in handling the physical surveying instrument, for example, statement 1: the physical surveying instrument is not enough for students to take turn to practice (median=3); statement 17: I want more interaction between instructors and students (median=3); statement 18: I need more guidance from instructor when I operate surveying instrument; and statement 20: I cannot understand without audio visual teaching aids used by instructor (median=3).

TABLE I. DEMOGRAPHIC CHARACTERISTICS OF PARTICIPANTS

Demographic characteristics		%
Age	20 - 34 years	50
	35 - 44 years	39
	45 - 54 years	11
Years of studies	Year 1 – 2	36
	Year 3 – 4	43
	Year 5 or more	14
	Graduated	7
Taken basic surveying course at WOU	Taking now	57
	Taken already	22
	Not taken	21
Taken land surveying course during diploma / technical / vocational studies	Yes	39
	No	61
Construction work experience	Less than 1 year	11
	1-5 years	36
	6 - 10 years	14
	More than 10 years	39
Surveying experience at workplace	Yes	43
	No	57



Fig. 2. Students' Responses to Statements Regarding their Degree of Interest in Sruveying Course.



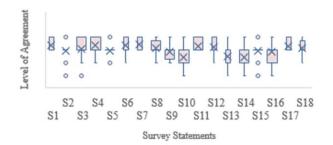


Fig. 3. Students' Responses to Statements Regarding their Degree of Interest in Operation of Physcial Surveying Instrument.

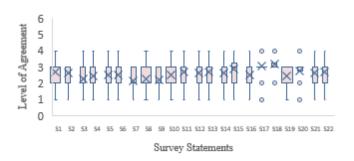


Fig. 4. Students' Responses to Statements Regarding their Challenges in Handling the Physcial Surveying Instrument.

The third section of the pre-survey questionnaires was to gauge students' attitude towards unconventional surveying course with virtual surveying simulator that comprises of two parts: students' degree of interest in learning how to operate virtual surveying instrument and their readiness to run virtual simulator on their personal devices such as their device types, window version, graphic card, internet connection, etc. Fig. 5 shows in general students were keen in learning how to operate virtual surveying instrument, for example, statement 1: I am very interested in the operation of virtual surveying instrument (median=3) and they are willing to spend more time to practice on how to operate virtual surveying instrument after leaving lab class in statement 16 (median =3). All the students possessed personal devices either laptop or desktop with Windows 7 and above. 61% of their devices have graphic card. 75% of the students had stable internet connection access and 86% of them were comfortable to download and install virtual simulator on their own.

C. Post Survey

Whereas in the post survey questionnaires, there were two sections in the post-survey. The first section was to find out if any changes of students' attitude to-wards unconventional surveying course with virtual surveying simulator after participating the virtual surveying field lab simulation classes. This section comprises of students' rating on self-efficacy, effectiveness of learning, instructors, virtual surveying activities, virtual surveying software, lab manual and exercise provided during the virtual lab simulation classes. Fig. 6 shows students' ratings and the students in general have responded positively towards the virtual surveying simulator learning experiences. The second section of the post survey questionnaires was to determine students' preference between surveying course with and without virtual surveying simulator. Fig. 7 shows that majority of the students agreed the surveying course with virtual simulator is better, corresponding to the challenges with the physical instrument, for example, statement 1: virtual surveying instrument at their desktop (median=3); statement 17: virtual simulator is better because there is more interaction between instructors and students (median=3); statement 18: virtual simulator is better because instructor could provide more guidance when I operate surveying instrument; and statement 20: virtual simulator is better because instructor is better because instructor could use it as audio visual teaching aids (median=3).

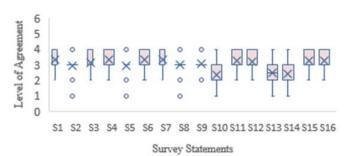


Fig. 5. Students' Responses to Statements Regarding their Degree of Interest in Operation of Virtual Surveying Instrument.

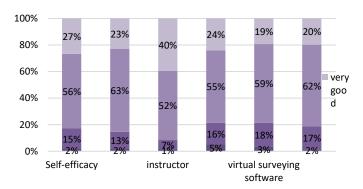


Fig. 6. Students' Rating on their Learning Experiences towards Surveying Simulator Lab Class.



Fig. 7. Students' Response to their Preference between Surveying Course with and without Virtual Surveying Simulator.

D. Comparison between Pre and Post Survey

Students' level of agreement on 10 parallel survey statements each related to learning interest and learning efficiency in surveying respectively from both pre and post survey are compared. A parametric test i.e., student t test for dependent or paired t test was used to find out any statistically significant mean change in learning interest and learning efficiency of surveying following the virtual simulator lab class as sample size, n < 30. The distribution is normal after verifying with the Kolmogorov-Smirnov test as p-value > 0.05. The mean±SD of learning interest in surveying before surveying simulator lab class was 30.86±2.965, and mean±SD after simulator lab class was 32.21±3.985. There was significant mean change in learning interest of surveying after simulator class as p-value < 0.05 (p =0.022) (Fig. 7). The mean \pm SD of learning efficiency in surveying before surveying simulator lab class was 26.86±3.608, and mean±SD after simulator lab class was 30.68±3.486. There was also significant mean change in learning efficiency of surveying after simulator class as p-value < 0.05 (p =< 0.001) (Fig. 8).

E. Direct Method

Besides reporting on the indirect method that captures students' perceptions of their learning experiences through survey questionnaire, a direct method involving an evaluation of students' quizzes in answering four different surveying topics upon completion of the virtual lab class (Fig. 9) and also the comparison of the year end final examination results of surveying course with the past year results before the introduction of virtual simulator (Fig. 10) were also employed in this study.

Fig. 9 illustrates that more than half of the students, i.e., 61% of them, passed their quizzes (average=44%), the lowest score for students who failed was 13% and the highest score was full mark, 100%. Majority of the students agreed that they had no difficulties in understanding the questions provided in the quizzes (median=3) and better understanding of the questions after carrying out the virtual surveying activities (median=3), but think they would be able to solve the questions if they have more time (median=3).

Fig. 10 depicts that the mean±SD score for group in year 2020 is higher at 67.70±21.544 as compared to year 2019 $(\text{mean}\pm SD = 41.81\pm 21.360)$ and 2018 $(\text{mean}\pm SD =$ 57.93±21.251). One-way ANOVA analysis confirms that there is a statistically significant difference between the mean score for each group as the significance value is 0.000 (p = 0.000), which is p-value < 0.05. The Tukey's HSD test i.e., the preferred test for conducting post hoc tests on a one-way ANOVA. The multiple (pair-wise) comparisons of scores between the groups shows that there is a statistically significant difference in the scores between year 2020 and 2019 (p =(0.000) and be-tween year 2019 and 2018 (p = 0.029). However, there is no significant difference of the scores for year 2020 and 2018 (p = 0.198). In short, this proves that the virtual simulator lab class introduced to the group in year 2020 helped the students scored better in their final examination as compared to the groups not introduced with the simulator lab class in year 2019 and 2018.



Fig. 8. Comparison between Student's Responses for Pre and Post Virtual Simulator Lab Class.

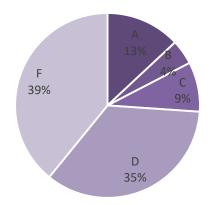


Fig. 9. Students' Quizzes Result at the End of the Simulator Class.

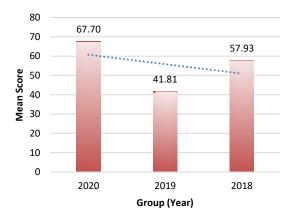


Fig. 10. Comparison of Mean Scores for Final Exam Results in Year 2020, 2019 and 2018.

F. Instructors' Rating

While the virtual simulator was received positively by the students, instructors were also asked to give their rating on students' learning experiences that comprises of learning interest, learning effectiveness, interaction between instructors and students, virtual surveying activities, virtual surveying software, lab manual and exercise pro-vided, based on their observation during the virtual lab class. (Fig. 11) The instructors in general have responded positively towards the virtual surveying simulator learning experiences.

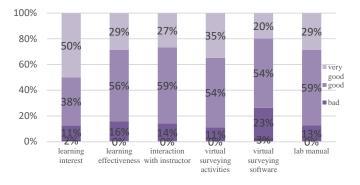


Fig. 11. Instructors' Rating on Students Learning Experiences towards Surveying Simulator Lab Class.

V. DISCUSSION

The statistically significant and positive results from the study clearly answer the research questions posed at the onset of the study. It is hypothesized that the virtual land surveying simulator will enhance students' learning interest and learning efficiency for land surveying course in blended distance learning setting at Wawasan Open University (WOU) in the time of Covid-19 pandemic. The null hypothesis of this study, which is, virtual land surveying simulator will have no effect at all on the learning effectiveness has been rejected. This finding is established when comparisons are made in between pre and post survey statements related to learning interest and learning efficiency in surveying respectively; in between the indirect method reflecting students' perceptions of their learning experiences and the direct method evaluating students' performance through quizzes and year end final examination; and in between students' rating and instructors' rating towards surveying simulator lab class.

In order to explain the results obtained, the instructors' interview and observation gave some insights on the students' learning behavior. The instructors observed that during the simulator class students paid full attention to them, the interaction between them and students were good, eventually students could clearly understand the learning objective and were able to operate the virtual surveying instrument as instructed. They also commented that during the learning process, virtual surveying simulator helped students to understand some of the surveying simulator allowed students to screen record the surveying activities history to the cloud / drive to share with the instructors in order to playback the recorded surveying activities to review students' learning problem and to provide constructive feedback.

It is found that the virtual surveying software is simple and easy to use, however, it is noted that there are some limitations with the software, for example some components of the virtual surveying instrument such as screws, knobs, buttons are not designed for students to manipulate, and some details of the virtual instrument operation procedure and interface are missing for students to learn. Students were not able to learn teamwork skills as they couldn't cooperate with the other course mate in a team to carry out the virtual surveying activities together. Despite those minor flaws, the instructors and students still perceived the virtual surveying simulator has effectively enhanced the learning interest and efficiency in both surveying course and in physical surveying activities.

In an open distance learning (ODL) setting, when linking the demographic characteristics of the participants, it was found that ODL students whom were largely made up of working adults, mature in age, more computer savvy with technology readiness, have certain measures of exposures to surveying experiences at their workplace or have some prior knowledge in surveying by taking land surveying related courses during pre-university study, they were more interested and had positive attitude in surveying, physical surveying instrument and virtual surveying simulators, as p-value < 0.05 (p =<0.001) using paired T-test. Their interests to discover more aspects of surveying were further enhanced with the virtual surveying simulator. Their surveying skills and understanding were reinforced through repeated practices and exercises using surveying simulator after classes.

Differing from the previous studies conducted by the conventional universities [3, 4, 7, 8, 9, 10, 20, 22, 8, 23], as an ODL university that offers blended or fully open distance learning delivery without regular face-to-face (F2F) contact in the physical classroom, WOU in this study adopted an ecosystem approach whereby the virtual land surveying lab simulator is part of that learning support system on 24x7 basis that comprises of online learning management system (LMS) and online assignment submission system (OAS) that provide students access to self-directed learning materials, online counselling and tutoring, electronic library resources, forum discussions etc. from anywhere remotely and at any time with personalized and self-paced learning experience. In assuring the quality of online teaching and learning, the quality assurance (QA) components are being integrated within the LMS of WOU [25]. Even during the Covid-19 lockdown, nationwide, the regional learning centers and offices in the urban cities that are equipped with physical libraries, laboratories, computer terminals and administrative support were closed temporarily, the interruption in learning and teaching process was able to be kept to a minimal level.

In this study, it is also recognized that virtual surveying simulator comes in handy especially amid pandemic outbreak, so that students could still carry out the surveying activities virtually, as the university couldn't get enough physical surveying instruments for students to keep their social distancing since the purchasing and maintenance cost of physical instruments is often expensive. This same sentiment is also echoed by other affected universities as well. Bolkas et al. (2021) pointed out that the Covid-19 pandemic has pushed universities to remote learning and opened the door to implement the novel desktop-based VR platform for surveying labs. [9] Tingerthal and Kaoni (2021) also expressed that the Covid-19 pandemic has forced the universities to pivot in the modality of online teaching and proposed the virtual surveying laboratory to incorporate even into a post Covid-19 curriculum. [10].

VI. CONCLUSION

It is concluded that the virtual land surveying simulator has shown statistically significant and positive results in stimulating learning interests and enhancing effectiveness for land surveying courses among blended open distance learning (ODL) students at Wawasan Open University (WOU) in the time of Covid-19 pandemic, solving many bottleneck problems associated with conventional surveying course. Both students and instructors have responded positively on the learning experiences towards the virtual surveying simulator lab class. Students' quizzes result at the end of the simulator class overall was satisfactory. Moreover, after the introduction of virtual surveying simulator, students' achievement in the year end final examination amid Covid-19 was better than pre-Covid-19 performance.

It is strongly recommended that the virtual surveying simulator should be added to the surveying field lab along with the physical surveying instrument, but never as a substitution to do away with the physical surveying instrument. It is suggested that the use of virtual surveying simulator in designing teaching activities as an effective visual teaching aid. More activities related to field of surveying should be added and at the same time students should be given more time to complete those surveying activities, at least a couple hours more. It is preferred that students first learn the physical surveying instrument to carry out the physical activities before learning the operation of the virtual surveying simulator to carry out the virtual surveying activities. Smaller class size is ideal for both physical and virtual surveying lab classes.

It will be still a long time before we could return to pre-Covid era and in the meantime, we will be living together with coronavirus in the new normal. Even in a post-Covid world, the landscape of education will never look the same anymore. More future work will focus on the immersive lab learning experiences with the promising use of virtual reality (VR), augmented reality (AR) and artificial intelligence (AI). And the virtual lab simulator could model after unmanned aerial vehicle / unmanned aircraft system (UAV/UAS) or known as drone, which keeps rising as a viable alternative to traditional land surveying. Greater samples size could be collected and more academic years could be monitored to compare the examination scores in the future research.

ACKNOWLEDGMENT

This study is supported by the Centre for Research & Innovation (CeRI) grant that sponsored the visiting scholar program to the Department of Civil Engineering, at National Taiwan University for the research collaboration on development of SimuSurveyX. We wish to express gratitude to Professor Patrick Shang-Hsien Hsieh and Professor Jen-Yu Han of National Taiwan University.

REFERENCES

- [1] Ministry of Higher Education, "Media statement: pengendalian aktiviti akademik di kampus institusi pendidikan tinggi semasa dan pasca perintah kawalan pergerakan" available at: https://www.mohe.gov.my/ en/broadcast/media-statements/pengendalian-aktiviti-akademik-di-kam pus-institusi-pendidikan-tinggi-semasa-dan-pasca-perintah-kawalan-per gerakan assessed 27 May 2020.
- [2] Ministry of Higher Education, "Media coverage: breathing life back into higher education available at: MoHE - Breathing Life Back Into Higher Education" assessed 19 September 2021.
- [3] Kuo, H.L, Kang, S.C., Lu, C.C., Hsieh, S.H. and Lin, Y.H., "Feasibility study: using a virtual surveying instrument in surveyor training," in: the

proceedings of the International Conference on Engineering Education (ICEE, 2007) 3-7 September 2007, Coimbra, Portugal.

- [4] Mills, H. and Barber, D., "A virtual surveying field course for traversing," in Sharing good practices: E-learning in surveying, geoinformation sciences and land administration FIG International workshop 2008, 11-13 June 2008, Enschede, The Netherlands.
- [5] Lu, C.C., Kang, S.C., Hsieh, S.H. and Shiu, R.S., "Improvement of a computer-based surveyor-training tool using a user-centered approach," Advanced Engineering Informatics, Vol. 23, 2008, pp. 81-92, doi: https://doi.org/10.1016/j.aei.2008.07.001.
- [6] Kang, S.C., Chuang, S.K., Shiu, R.S., Chen, Y. and Hsieh, S.H., "SimuSurvey X: an improved virtual surveying instrument running off a game engine," in: proceedings of the International Conference on Computing in Civil and Building Engineering (ICCCBE, 2010) July 2010, Nottingham, UK.
- [7] Hazar, D. and Nicoletta, A. V., "An innovative software application for surveying education, Computer application in engineering education," Vol. 22, No. 3, 2011, pp. 551-562, doi: https://doi.org/10.1002/cae.205 80.
- [8] Gao, C.Y. and Wu, Q. T., "Design and practice of surveying experiment system based on a virtual platform," International Journal of Emerging Technologies in Learning (iJET), Vol. 12, No. 4, 2017, pp. 53-61, doi: https://doi.org/10.3991/ijet.v12i04.6924.
- [9] Bolkas, D., Chiampi, J., Chapman, J., Fioti, J., Gaffney, D., "Surveying Reality (SurReal): software to simulate surveying in virtual reality," ISPRS International Journal of Geo-Information 2021, Vol. 10, 2021, No. 5, doi: https://doi.org/10.3390/ijgi10050296.
- [10] Tingerthal, J. and Kaoni, K., "Implementing a virtual surveying lab," in: 2021 ASEE Virtual Annual Conference, 26-29 July 2021, Virtual Meeting.
- [11] Chi, H.L., Kang, S. C., Wang, X., "Research trends and opportunities of augmented reality applications in architecture, engineering, and construction," Automation in Construction, Vol. 33, 2013, pp. 116-122, doi: http://dx.doi.org/10.1016/j.autcon.2012.12.017.
- [12] Rahimian, F. P., Arciszewski, T., Goulding, J. S., "Successful education for AEC professionals: case study of applying immersive game-like virtual reality interfaces," Visualization in Engineering 2014, Vol. 42 No. 4.
- [13] Li, X., Yi, W., Chi, H. L., Wang, X., Chan, A. P. C. "A critical review of virtual and augmented reality (VR/AR) applications in construction safety," Automation in Construction, Vol. 86, 2018, pp. 150-162, doi: https://doi.org/10.1016/j.autcon.2017.11.003.
- [14] Wang, P., Wu, P., Wang, J., Chi, H.L., Wang, X., "A critical review of the use of virtual reality in construction engineering education and training," International Journal of Environmental Research and Public Health, Vol. 15, No. 6, 2018, pp. 1204, doi: https://doi.org/10.3390/ije rph15061204.
- [15] Freina, L. and Ott, M., "A literature review on immersive virtual reality in education: state of the art and perspectives," in: conference eLearning and software for education (eLSE, 2015) April 2015, Burcharest, Romania.
- [16] Potkonjak, V., Gardner, M., Callaghan, V., Mattila, P., Gütl, C., Petrović, V. M., and Jovanović, K., "Virtual laboratories for education in science, technology, and engineering: A review, Computers & Education," 95(2016), 2016, pp. 309-327, doi: https://doi.org/10.1016/j. compedu.2016.02.002.
- [17] Salmerón-Manzano, E. and Manzano-Agugliaro, F., "The Higher Education Sustainability through Virtual Laboratories: The Spanish University as Case of Study". Sustainability, Sustainability 2018, Vol. 10, No. 11(4040), 2018 doi: https://doi.org/10.3390/su10114040.
- [18] Checa, D. and Bustillo, A., "A review of immersive virtual reality serious games to enhance learning and training." Multimedia Tools and Applications 2020, Vol. 79, No. 4, 2020, pp. 5501-5527, doi: https://doi.org/10.1007/s11042-019-08348-9.
- [19] Shalaunda, M.R. and Kent, J. C., "Virtual laboratories in undergraduate science and engineering courses: a systematic review, 2009 – 2019," Journal of science education and technology 2021, Vol. 30, 2020, pp. 16-30, doi: https://doi.org/10.1007/s10956-020-09866-0.

- [20] Ellis, R.C.T., Dickinson, I., Green, M., Smith, M., "The implementation and evaluation of an undergraduate virtual reality surveying application," in: proceedings of the Built Environment Education Conference (BEECON, 2006), 12-13 September, 2006, London, UK.
- [21] Lu, C.C., Kang, S.C. and Hsieh, S.H., "SimuSurvey. A computer-based simulator for survey training," in: proceedings of the 2007 W78 Conference, 26-19 June 2007, Maribor, Slovenia.
- [22] Hazar, D., Nicoletta, A. V., Garver, S., "An interactive virtual environment for learning differential levelling: development and initial findings," Advanced in Engineering Education (ASEE), Vol. 4, No. 4. 2014.
- [23] León, J. G. and Morales, G. L., "The interactive surveying instructor (ISI) for teaching optical-mechanical instruments readings in surveying

engineering," in: International Association for Development of the Information Society (IADIS) International Conference on e-Learning, 17-19 July 2018, Madrid, Spain.

- [24] Chew, B. L., Rahim, M. A., Vighnarajah, "Integration of EBSCO discovery service widget into the learning spaces of LMS: A case study of Wawasan Open University," Asian Association of Open Universities Journal, Vol. 12, No. 2, 2017, pp. 137-153, doi: https://doi.org/10.1108/ AAOUJ-01-2017-0013.
- [25] Liew, T.K. and Toeh, A.P. "Assuring the quality of online teaching and learning: the case of Wawasan Open University," Asian Association of Open Universities Journal, Vol. 7, No. 1, 2012, pp. 13-33.